
# RRWC URRWRCP Impoundment Drawdown EGLE Permit No. WRP038291 v.1 Village of Brooklyn, Jackson County, MI





9436 Maltby Road, Brighton, MI 48116 810.225.0539 office | 810.225.0653 fax



#### Finding solutions in a complex world

I.	Introduction	_1
	Description of Drawdown	
	Description of Survey	
IV.	Results	4
	List of Figures & Tables	
Figur	re 1. Stranded Aquatic Organism Survey Area Map	3
Figur	e 2. Relocation Reach Map – Swain Park	_4
Table	e 1. Fish species, number, and total length collected during the stranded aquatic organism survey	. 5

#### **Appendices**

Appendix A: Daily Drawdown Log and Stranded Aquatic Organism Survey Data Sheets

Appendix B: Daily Summary of Stranded Aquatic Organisms

**Appendix C**: Photos of Stranded Aquatic Organisms

Finding solutions in a complex world

#### Brooklyn Impoundment Partial Drawdown Stranded Aquatic Organism Rescue and Relocation Data

#### I. INTRODUCTION

Dam owner(s) and address: Daniel Ross, 7190 Brooklyn Road, Jackson MI 49201

EGLE Permit: WRP038291 v.1

**Dam function:** Supplied hydroelectric power though 2006, however since that time the dam has

no function.

**Regulatory authority:** The Brooklyn Dam is regulated by the Department of Environment, Great Lakes, and Energy (EGLE) under Part 315, Dam Safety of The Natural Resources and Environmental Protection Act, 1994 PA 451, as amended (NREPA).

Name: Impoundment: Brooklyn Impoundment/Millpond

**Tributary:** River Raisin and Kedron Drain

**Size (acres):** Approx. 23.33-acre impoundment

**Depth:** Maximum depth 14 feet (ft)

**Substrate:** Detritus (peat) and dense mats of aquatic vegetation covering 90-100% of the downstream impoundment behind the Old Irish Mill. Vegetation dominated by submergent invasive Eurasian watermilfoil (*Myriophyllum spicatum*) and curly leaf pondweed (*Potamogeton crispus*). The upstream impoundment consisted largely of emergent white-water lily (*Nymphaea odorata*) and spatterdock (*Nuphar advena*) occupying nearly 100% of the upper limits of the impoundment with dense stands of submergent muskgrass (*Chara* spp.).

**Coordinates:** 42.10928, -84.24565

**River mile:** Brooklyn Dam is located 11 river miles from the headwaters near Mercury Lake, Lenawee County, MI along its 149-mile route where the River Raisin terminates in Lake Erie at Monroe, MI.

**Project Location:** Brooklyn Dam and the associated impoundment are located at 221 Mill Street, in the Village of Brooklyn, Columbia Township, Jackson County, MI. Township 04S, Range 02E, Section 19.

County: Jackson

**Drainage area at survey site:** The dam is located on the River Raisin River, within the Norvell Lake River Raisin sub watershed (HUC12: 041000020102). The total drainage area for the sub watershed is approximately 33,315 acres with the watershed area upstream of the dam at approximately 19,519 acres. The impoundment is located within the headwater's region of the watershed and drains a large complex of lakes and wetlands located upstream.



**Surrounding land use:** Agricultural, Developed, Emergent/Scrub Shrub Wetland, Floating Leaf-Aquatic, Open Water Impoundment-Aquatic, Residential, and Riparian Forest.

#### II. DESCRIPTION OF DRAWDOWN

**Purpose** – Permanent partial drawdown of the Brooklyn Impoundment of approximately 11 ft. A complete drawdown, additional 7.5 ft., and restoration of approximately 1,500 ft. of the River Raisin utilizing Natural Channel Design through the former impoundment in 2025.

**Rate and Duration:** EGLE permit conditions required a drawdown rate of no more than 0.5 ft. per day, however, to reduce organism stranding, sediment mobilization and flow to downstream receiving waters the rate of drawdown was conducted over a 39-day period from August 8 through September 18, 2023, for an average drawdown rate of 0.17 ft. per day.

**Methods:** Daily inspections of the drawdown area were conducted during the entire drawdown period.

**Personnel:** Stranded aquatic organism survey rescue and relocation efforts were conducted by staff of Niswander Environmental.

**Pre-Drawdown Aquatic Organism Survey:** SCUBA mussel survey was conducted in the impoundment on June 6, 2023, prior to the drawdown, to locate any mussels in the impoundment to then be relocated. No mussels or mussel habitat was identified during the SCUBA survey. A detailed survey report is currently in prep and will be submitted to agencies when completed.

**Date(s) of stranded aquatic organism survey:** Daily stranded aquatic organism surveys were initiated on August 8 and concluded on September 18. However, additional surveys were conducted after conclusion of the drawdown through October 13, 2023.

#### III. DESCRIPTION OF SURVEY

**Type of stranded aquatic organism survey completed:** Visual inspection of Brooklyn impoundment (Figure 1 below).



Figure 1: Stranded Aquatic Organism Survey Area Map

**Method of detection:** Visual inspections utilizing kayaks, walking/wading surveys and view buckets as needed.

**Search area for stranded aquatic organisms:** Niswander Environmental staff conducted daily stranded organism surveys in the dewatered portion of the impoundment in the early morning to collect stranded organisms to reduce stress from rising air temperatures and mortality due to predators.

#### Stranded aquatic organism handling and processing procedures:

Stranded aquatic organisms were identified to species, measured (total length, mm) and representative photos taken. Organisms were placed into appropriate travel equipment for relocation. A staff member relocated the organisms to the relocation reach for immediate release (Figure 2).



Figure 2: Relocation Reach Map – Swain Park

All appropriate permits and permissions for this project have been issued per state and federal agency requirements. Additionally, Niswander Environmental and Holland Engineering staff have Scientific Collectors permits through Michigan Department of Natural Resources (MDNR).

**Safety and access issues:** Nearly the entirety of the Brooklyn impoundment substrate consists of flocculent detritus making it unsafe and impossible to walk on, so the survey was largely conducted by kayak and from the shoreline. Due to numerous private ownership issues around the perimeter of the impoundment this methodology was the most efficient and effective method for conducting the survey.

#### IV. RESULTS

Niswander staff conducted a thorough daily stranded aquatic organism survey dedicating over 35 hours during and after the drawdown period looking for organisms that were stranded or may have succumb to mortality due to stress induced by the drawdown of the Brooklyn impoundment (Appendix A). A summary of the daily data is shown in Appendix B and more detailed data is documented in Table. 1 depicting species, number, and total length range in mm. In total, 210 fish representing 10 species were collected in the impoundment and relocated downstream of the Brooklyn Dam in the River Raisin at Swain Park. In addition, 3 common carp and 1 northern pike were found dead and largely decomposed downstream of the dam in the River Raisin. The length of these individual fish would have been greater than 250 mm.



No mussels were observed during the drawdown and only one shell from a giant floater that had been dead for some time was observed. See Appendix C for related photos of stranded aquatic organisms.

Species	Number	Number	<b>Total Length</b>
•	Live	Dead	Range (mm)
Black Crappie (Pomoxis nigromaculatus)	7	0	53-217
Bluegill (Lepomis macrochirus)	71	0	50-153
Brown Bullhead (Ameriurus nebulosus)	2	0	254,308
Common Carp (Cyprinus carpio)	1	3*	163
Common Shiner (Luxilus cornutus)	2	0	70-80
Golden Shiner (Notemigonus crysoleucas)	1	0	162
Green Sunfish (Lepomis cyanellus)	26	0	76-149
Hybrid Sunfish ( <i>Lepomis</i> spp.)	19	0	102-156
Northern Pike (Esox lucius)	0	1*	
Pumpkinseed ( <i>Lepomis gibbosus</i> )	72	0	76-130
Redear (Lepomis microlophus)	12	0	101-127
Giant Floater ( <i>Pyganodon grandis</i> )	0	1	84 length
			54 width
Total	213	4	
* Indicates fish not able to be accurately			
measured due to decomposition, however			
greater than 250 mm in TL			

Table 1. Fish species, number, and total length collected during the stranded aquatic organism survey.





## Appendix A

DAILY DRAWDOWN LOG AND STRANDED AQUATIC ORGANISM SURVEY DATA SHEETS

Date: _ <sup>8</sup> · <i>II</i> ・23 Drawdown Date	Day
Arrive Time: 1345 Depart Time:	1500
Staff: Chas Freiburger	
Staff Gage Reading N/A Time	
Optic Viewer Time	1330
Weather:	
Air Temperature 77°F	
Water Temperature	
Water Clarity (i.e. clear, opaque, turbid, muddy)	Clear
Detail Actions Taken (i.e. details on gate adjustment):	
- Open gate wiscon From Flat 0.56-0.8' - Water depth over spillway 0.3' at 1335	raised gate approx. 0.25°
- Measure with 10d From SE concrete Flat upst	ream was 7.3
WEL above depth of reFusal 17.7'	
Flow measurement at Swain Park at Bridge	
Note any Concerns:	25' x 0.6' x 3.28 Fps = 49,2 cfs
none	× 0.85
	41,8 cts
No Stranded Fish or mussels	(30 minutes)
Communication with Others at Project Site:	
looking down at a	photo point river raisin, bottom of dam looking discharge clear, Viger Nooney Dam
Bassadan (1)	

B	
Date:	don Day 3
Arrive Time: Depart Time:	1/00
Staff: Chris Freiburger Moda hos	ec
Staff Gage Reading 10d 7.4' 60 WG/ Time	
Optic Viewer D.63 Time	0838
Weather:	
Air Temperature	
Water Temperature	
Water Clarity (i.e. clear, opaque, turbid, mudd	v) _cear
Detail Actions Taken (i.e. details on gate adjustment):	
Roised Screw gate from 0.86 -> 1. Showe gate should be raise	d approximably 0.51
Note any Concerns:	
NIA	*
No Stranded Fish or Muss	els (20 minutes)
Communication with Others at Project Site:	
r/A	6
Photo taken looking down at slurage	e duchange
Recorder: Chris frely	

	Date: <u>g.13.23</u>	Drawdown Date	3			
	Arrive Time: 085 0	Depart Time:	0952			
	Staff: Chris Fresburger				dia vod 7	7.6
	Staff Gage Reading NIA	Time	0907	5+24	die von	168 OZ
	Optic Viewer 6.26	Time	0823			
	Weather:					
	Air Temperature 68°F					
	Water Temperature	-				
	Water Clarity (i.e. clear, opaque	e, turbid, muddy) .	Clear			
	*					
	Detail Actions Taken (i.e. details on gate	e adjustment):				
	Slune gate savew at 1.06 m	weed to the	1.12 (0.0	·) = (	Laurs	
_	œ 0985	5				
=	ow measurement at Swain's	Park				
	Note any Concerns:  No Concerns RIC FI	4.7 Savor	25 Wide v	0.65 D x	16.25 X	27.6
	No concerns all S	ما الما المادي	6 ale 50	יו ב שיב דיי	+ +/5c2	× 0.85
	Flow over the to		1 1010 34			23.4 cfs
		( <sup>2</sup>				
	No Stranded Fish	or Mussels	(30 Min	utes)		
	Communication with Others at Project	Site:				
	Photo Log: 2 photos of impound	ment Criver rai	'sin + Kedron)	, Water clas	rity Shot d	lown
	Recorder: Chris Tresbuys	r		bottom of day	gok dische dam look	ing to wong

Date: 8/14/23	Drawdown Date	4			
Arrive Time: 07/5					
Staff: Chris Freiburger		Stalia	rod	8.42 +0	WSL
Staff Gage Reading					
Optic Viewer OL25 = -0	.99 Time <u>06</u>	25 rocking			
Weather:					
Air Temperature	67°F				
Water Temperature					
Water Clarity (i.e. clear,	opaque, turbid, muddy)	Clear			
Detail Actions Taken (i.e. details	on gate adjustment):	to the	1 / 0	07/5	
Turned Screw gate 3 to 12.6' from WSL to dep	une to move gat	e down to	reading	locatio	1
install book barrier upstr Staff gage installed 12	ean of dam	p Jibatu Pote			
Other:  8/14/2023 10:46cm  Sover  8/14/2023 2:26pm  Sreff Ga  Communication with Others at	Cruked clown 3 High was at 1.10, N Staff Cuage 12.1 UK 12.02 Cruhed 5 time Project Site:	1.06 1.06 18 Screw 461 Yes (WAS 1.04, New	No or ,1.00)	strandad Mussel (30 M	5
Photo Log: Shot down to disch		Upstream to Dam	<u> </u>		
	River <u>X</u> Looking		X		
Other: Srew Photo	of staff gage	- adjust ment			
Recorder: Chris frely	∠				

Date: 8/15/2629 Drawdown Date
Arrive Time: 9:49 am Depart Time: 11:15 am
Staff: T. Losee
Staff Gage Reading 12.36 Time 9:50 am  Optic Viewer 7:47 cm
Optic Viewer Time
Weather:
Air Temperature62°
Water Temperature
Water Clarity (i.e. clear, opaque, turbid, muddy)
Detail Actions Taken (i.e. details on gate adjustment):  (Turple) screw gate 2 turps to move gate up to 1.2@9:55  Screw started at 1.0, move to 1.2 (up 0.2 inches)
No stranged Fish or mussels (30 minutes) Other:
Communication with Others at Project Site:
Photo Log: Shot down to discharge
Looking East Raisin River Looking Upstream to Kedron
Other: Screw gate photos of adjustments  Recorder:

0	1 /27	Drawdown Date	-		
Date: _S	116/23	Depart Time:	11:65		
	BRIDGLAND				
	Reading	Time	09:12		
	-0.80	Time	09:10		
Weather:					
	Temperature 63° F				
	ter Temperature				
	ter Clarity (i.e. clear, opaqu	ie, turbid, muddy)	CLEAR		
	ns Taken (i.e. details on ga				
	PRNED SCREW		TURNS TO	MOVE GA-	E UP
	To 125/16", or				
	123/16", or 1.0		01,12		
Other:					
Communicati	ion with Others at Project	: Site:			
Photo Log: S	Shot down to discharge	Lookin	g Upstream to Dam		
L	ooking East Raisin River	Lookin	g Upstream to Ked	ron	
	<b>在一个一个大大的</b>				
	Other: Scaed Ga-	TE AFTER.	2 Turns a	STAFF GANGE	
Para 1	7112-11				
Recorder:	leff Delglu				

Date: 8-17-2023 Drawdown Date
Arrive Time: $9:95$ Depart Time: $9:95$
Staff: Loset
Staff Gage Reading 12.60 Time 9:20
Optic Viewer $\frac{-0.76}{}$ Time $\frac{9.17}{}$
Weather:
Air Temperature68
Water Temperature
Water Clarity (i.e. clear, opaque, turbid, muddy)
Detail Actions Taken (i.e. details on gate adjustment):
Turved Screw gate 3 turns of
Stat 1.05, Ens 1.10
Other:  * @ 7:15 pm on 8-16-2023, turned screw gate 2 turns up.
No Strandel Fish or mussels (30 minutes)
Depris from city was opsite. he checks it everyday he said he also checks water at fork. He has not seen any problems Photo Log: Shot down to discharge Looking Upstream to Dam
Other: STAFF GRULL AND SCREW BEROLE AND AFTER
Recorder: Lu See

Date: 8.18.23 Drawdown Date	
Arrive Time: 6946 Depart Time: 10 42	
Staff: Chris Freiburger	
Staff Gage Reading 12.52 Time 0940	
Optic Viewer Time	
Weather:	
Air Temperature LooF	
Water Temperature	
Water Clarity (i.e. clear, opaque, turbid, muddy)	
Detail Actions Taken (i.e. details on gate adjustment):	
Opened stone gate & turms at 0950.	
Staff gage dropped From 12.52 => 12.50 in approx 1 h	6.
Other:	
No strandel Fish or Mussels ( 30 minutes)	
Communication with Others at Project Site:	
Photo Log: Shot down to discharge Looking Upstream to Dam	
Looking East Raisin River X Looking Upstream to Kedron X	
Other: Photos prior to screw gate opening & after Staff gage reading on site at 0946	
Recorder: Chu f	

Date: 8.19.23 Drawdown Date9	
Arrive Time: Depart Time:	
Staff: Chris Freiburger	
Staff Gage Reading	
Optic Viewer	
Weather:	
Air Temperature 56° F - Sway	
Water Temperature	
Water Clarity (i.e. clear, opaque, turbid, muddy)	
Detail Actions Taken (i.e. details on gate adjustment):	
Closed gate 1 crank e 0850 - screw 1.12 7 1.11	
closed gate I crank e 0850 - screen 1.12 - 1.15 1.11 closed gat I additional crank at 0915 From 1.11 - 1.10	
Staff gage reading dropped from 11.81 7 1179 from 0900 -0915	
Closed gave is cranks 1504 staff gage readings 11.55	
1.10 - 1.07 Other:	
No Stranded Fish or Mussals (30 Min)	
NO Stranded fish or Mussall (30 Min)	
Communication with Others at Project Site:	
Photo Log: Shot down to discharge Looking Upstream to Dam	
Looking East Raisin River Looking Upstream to Kedron	
	20
Shot of Sluce gate screw before & at The	
Recorder: Muful	
Cary Koepla	
OSSIAN FON	

260 413 9732

Date:	Drawdown Date	
Arrive Time:	: <u></u>	
Staff:	hris Freiburger	
Staff Gage Ro	Reading 10.98 Time <u>0733</u>	
Optic Viewe	er <u>~2.36</u> Time <u>07.35</u>	
Weather:	Sung	
Air T	Temperature 620F	
	iter Temperature	
Wat	iter Clarity (i.e. clear, opaque, turbid, muddy)	
Detail Action	ons Taken (i.e. details on gate adjustment):	
4 cra	went from 1.07 -> 1.03	
Screw	went from 1.07 -> 1.03	
Other:		
	No stranded Fish or Mussell (30 Fish)	
Communica	cation with Others at Project Site:	
Communica		
Photo Log:	: Shot down to discharge <u>X</u> Looking Upstream to Dam <u>X</u>	
	Looking East Raisin River Looking Upstream to Kedron	
	Other: Staff gage de 0733	
	Stone gate Screw prior to movement to	Close
Recorder:	Chir July	

Date:	21.21.23	Drawdo	wn Date			
Arrive Time: _	0820	Depart T	ime:			
Staff: Chr.	s Freiburger					
Staff Gage Rea	ading 10.4		Time	0830		
Optic Viewer	- 2.77		Time _	0825		
Weather:						
Air Te	mperature	1-				
Wate	r Temperature		*			
Wate	r Clarity (i.e. clear, opaque	e, turbid,	muddy)	Clear	no sme	Ч
Detail Actions	Taken (i.e. details on gate	e adjustm	nent):			
- 10	action gate	no t	adjus	fed		
	J					
Other:						
	No stranded t	-ish	or	Mussels	(30 M)	nutes)
Communicati	ion with Others at Project	Site:				
						7790m±1
Photo Log: S	Shot down to discharge	<u>x</u>	Lookin	g Upstream	to Dam	χ
~ L	ooking East Raisin River	_x	Lookin	g Upstream	to Kedron	<u>×</u>
	Other: Staff	gage				
*	<i>(</i> 1)					
Recorder: _	his Jup					

Date: 8-22-2023 Drawdown Date 12
Arrive Time: $8:10$ Depart Time: $3:45$
Staff: Losee
Staff Gage Reading $10.50$ Time $9:10$
Staff Gage Reading $10.50$ Time $8:10$ Optic Viewer 7:23
Weather:
Air Temperature
Water Temperature
Water Clarity (i.e. clear, opaque, turbid, muddy)
Detail Actions Taken (i.e. details on gate adjustment):
Crawled screw gate one topen up From 1.03 to 1.04
Fron 1.03 to 1.04
a 4:45 PM
Other: Se Card USIT on 3(22/2023 @ 4:45 PM)  Crowned Screw 2 + Imes (0.02 iroles) UP  Crowned Screw 10.46
Se Cano Vision 2 + Imes (0.01 (1008))
staff Googe 10.46
Staff Guoge 10.76 WATER CLEAR No Stranded Fish or mussels (30 min
Communication with Others at Project Site:
Photo Log: Shot down to discharge Looking Upstream to Dam
Looking East Raisin River Looking Upstream to Kedron
Other:

Recorder:

Date: <u>2,24,23</u> Drawdown Date <u>19</u>
Arrive Time: 1430 Depart Time: 1530
Staff: Freibugor
Staff Gage Reading 1520 Time 10-67 9.67
Optic Viewer
Weather:
Air Temperature $25^{\circ}$
Water Temperature
Water Clarity (i.e. clear, opaque, turbid, muddy)
Detail Actions Taken (i.e. details on gate adjustment):
no action.
Other:
No stranded Fish or mussels (30 min)
Communication with Others at Project Site:
Photo Log: Shot down to discharge Looking Upstream to Dam
Looking East Raisin River $X$ Looking Upstream to Kedron $X$
Other: Staff gage
Recorder:

Date:	n Date/5
Arrive Time: 6945 Depart Tin	ne: 1300
Staff: Chris Freiburger / Todd L	o stee
Staff Gage Reading 9.80 / 9.77 Til	me <u>0950 / 1150</u>
Optic Viewer Til	
Weather:	
Air Temperature68° F	
Water Temperature	
Water Clarity (i.e. clear, opaque, turbid, m	uddy)elear / no odor
Detail Actions Taken (i.e. details on gate adjustment 3 cranks gate open at or	
Other:	, in the second
Conducted Stranda Missel	+ fish survey
Conducted Strand Missel Nor Strand Fish e	muceds (20 min)
Communication with Others at Project Site:	
Photo Log: Shot down to discharge	Looking Upstream to Dam
Looking East Raisin River	Looking Upstream to Kedron
Other: Staff gage	/ dione footage + Strondel Survey.
Recorder: Chris Freiburge	

#### **Appendix B: Daily Reporting Form**

#### Project Information

Project name:

Waterbody: Rouse Raisin

Dam/Reservoir name: Brooklyn

Stream Group:

County:

Jackson

#### Rescue Operation Information

Surveyor names: Chris Freiburger / Todd Losee

8/25/23 Survey date:

Area surveyed (acres): 25

Time searched (minutes x number of surveyors): 2 x 90 = 180 minute,

Water temperature (°F):

Air temperature (°F): 68°F

Visibility (cm): Clear - 2' water depty

Substrate composition(s): 5.14

Describe any deviations from Drawdown Protocol (if applicable):

NIA

Describe any access/safety issues:

#### Other relevant observations:

Steep slopes around impoundment near dam 2/14 channel with good velocities From impoundment behind dam until open lily pad. Flow approx. &' wide x 3' darp

#### Results

Evidence of Mussels:

- None None
- ☐ Mussel Shell Only Subfossil (nacre chalky; periostracum largely missing; shell edges chipped or cracked)
- ☐ Mussel Shell Only Weathered Dead (nacre not glossy; periostracum starting to flake off; algae and/or marl on inside of shell if shell is exposed to water)
- ☐ Mussel Shell Only Fresh Dead (nacre intact and glossy; periostracum intact; perhaps soft tissue present; shell halves often joined by hinge ligament)
- ☐ Living Mussels

Shell Only Species and Numbers:

Living Species and Numbers:

No Fish or Mussel species stranded Noted carp throughout impoundment living

Use separate page for site sketch and include search area, locations of shells and live mussels, and location and direction of photos.

## Required Attachments 1. Location Ma 2. Photo Logarithms

1. Location Map - South area

2. Photo Log

III) devotred

35

devabrel

Date:	$\Im \cdot 2 \zeta \cdot 23$ Drawdo	wn Date/
Arrive Time	ne: <u>1155</u> Depart	Time:1230
Staff:	Freiburger / Benson	
Staff Gage	e Reading 9.16	Time
Optic View	wer 4.25	Time
Weather:		
Ai	ir Temperature 73° F	-
W	Vater Temperature	-
W	Vater Clarity (i.e. clear, opaque, turbid,	muddy) clear - no odor
	tions Taken (i.e. details on gate adjustn	
Closed 1	Aluie gate Row 2 x15	to reduce gate apening
	1.09 -> 1.07	
,	Conducted Strandel Fish o	+ Mussel Survey
Communi	nication with Others at Project Site:	
Photo Log	Shot down to discharge X  Looking East Raisin River  Other: Lope, Staff	
Recorder	r: Iroly	

### **Appendix B: Daily Reporting Form**

#### Project Information

Project name:

Waterbody: River Raisin

Dam/Reservoir name: Brooklyn

Stream Group:

County: Jackson

#### Rescue Operation Information

Surveyor names: Fre burge!

Survey date: 8.26.23

Area surveyed (acres): 25

Time searched (minutes x number of surveyors): \ \ \ 90 = 90 \ munule

Water temperature (°F):

Air temperature (°F): 573°F

Visibility (cm): Clear - 8'

Substrate composition(s): 5.1+

Describe any deviations from Drawdown Protocol (if applicable):

ALM

Describe any access/safety issues:

MA

Other relevant observations:

Dec comment from 08/25/23.

#### Results

Evidence of Mussels:

- None None
- Mussel Shell Only Subfossil (nacre chalky; periostracum largely missing; shell edges chipped or cracked)
- ☐ Mussel Shell Only Weathered Dead (nacre not glossy; periostracum starting to flake off; algae and/or marl on inside of shell if shell is exposed to water)
- ☐ Mussel Shell Only Fresh Dead (nacre intact and glossy; periostracum intact; perhaps soft tissue present; shell halves often joined by hinge ligament)
- ☐ Living Mussels

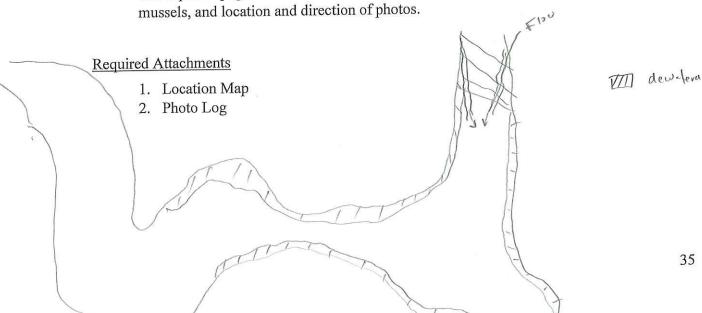
Shell Only Species and Numbers:

Living Species and Numbers:

No Fish or muscel live or dead shalls noted

Corp present in impoundment

Use separate page for site sketch and include search area, locations of shells and live mussels, and location and direction of photos.



Date: Drawdown Date
Arrive Time: 0845 Depart Time: 1000
Staff: Fieibsiger
Staff Gage Reading 9.34 / 8.31 Time 0849 / 0940
Optic Viewer Time Time S23
Weather:
Air Temperature 57° F
Water Temperature
Water Clarity (i.e. clear, opaque, turbid, muddy) Clear + no odor thro discharge
Detail Actions Taken (i.e. details on gate adjustment):
Closed gate down From 1.07 -> 1.05 @ 0851
Closed gale down from 1.05 -> 1.04 @ 0943
Closed gate Lown 3 cranks @ 1320
Other:
y.
Communication with Others at Project Site:
Photo Log: Shot down to discharge <u>Y</u> Looking Upstream to Dam <u>Y</u>
Looking East Raisin River <u>X</u> Looking Upstream to Kedron <u>V</u>
Other: gage rending at 0849
Sluce gale screw prior to adjustment & after
Recorder: <u>Inluga</u>

#### **Appendix B: Daily Reporting Form**

#### Project Information

Project name:

Waterbody: River Roisin

Dam/Reservoir name: Brooklyn

Stream Group:

County:

#### Rescue Operation Information

Surveyor names: Fireburger

Survey date: 2.27. 23

Area surveyed (acres): 20 acres

Time searched (minutes x number of surveyors): 1 4 90 = 90 minutes

Water temperature (°F): 57°F

Air temperature (°F):


Visibility (cm): Shighty turbed -4'

Substrate composition(s): 5,114

Describe any deviations from Drawdown Protocol (if applicable):

N/A

Describe any access/safety issues:



R	esu	lts
~ ~	CDU.	

Evider	ace of Mussels:
文	None
	Mussel Shell Only - Subfossil (nacre chalky; periostracum largely missing; shell
	edges chipped or cracked)
	Mussel Shell Only - Weathered Dead (nacre not glossy; periostracum starting to
	flake off; algae and/or marl on inside of shell if shell is exposed to water)
	Mussel Shell Only – Fresh Dead (nacre intact and glossy; periostracum intact;
	perhaps soft tissue present; shell halves often joined by hinge ligament)
	Living Mussels

Shell Only Species and Numbers:

Living Species and Numbers:

Carp present in impoundment

Use separate page for site sketch and include search area, locations of shells and live mussels, and location and direction of photos.

#### Required Attachments

- 1. Location Map
- 2. Photo Log

Date: 9.28.23 Drawdown Date
Arrive Time: Depart Time:
Staff: Freiburge
Staff Gage Reading 7.72 Time 1654
Optic Viewer 5:69
Weather:
Air Temperature Sung 730F
Air Temperature Sonny 73°F  Water Temperature
Water Clarity (i.e. clear, opaque, turbid, muddy) _ slight to.bidity in impoonline t - seech. 41
Detail Actions Taken (i.e. details on gate adjustment):
nonc
Other:
$M$ $\lambda$ -
Communication with Others at Project Site:  #1/1. Spoke w/Bruce landowner on Water Street backs up to impoundment.
Photo Log: Shot down to discharge Y Looking Upstream to Dam
Looking East Raisin River K Looking Upstream to Kedron K
Other: Staff gan
Outer, Jan Jan
Recorder: Lua.

#### **Appendix B: Daily Reporting Form**

#### **Project Information**

Project name:

Waterbody: Raisin

Dam/Reservoir name: Brookly

Stream Group:

County:

#### Rescue Operation Information

Surveyor names: Ficher

Survey date: 8 . 28 . 23

Area surveyed (acres): 16 acres

Time searched (minutes x number of surveyors): 1 x 80 - 80 mm searched

Water temperature (°F): -

Air temperature (°F): 73°F

Visibility (cm): water slightly turbed in impounder

Substrate composition(s): 5114

Describe any deviations from Drawdown Protocol (if applicable):

NIA

Describe any access/safety issues:

SIL

Other relevant observations:

- N/A

#### Results

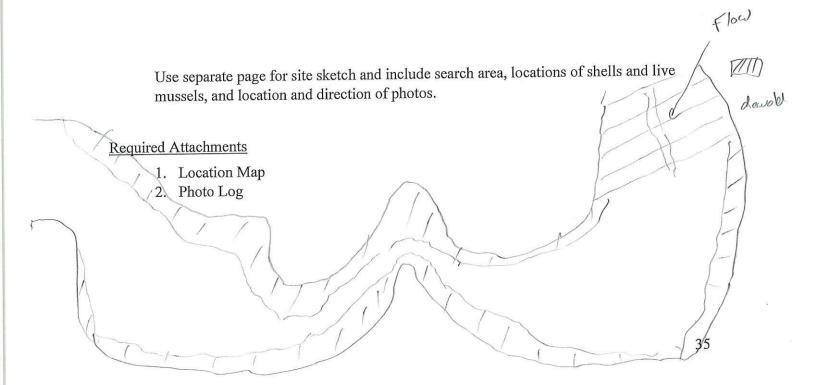
	And the second s	
- 1 1	03 1	
Lixindance	of Mussels:	
L'A TOTALLA	OI MIDOOMIO.	

- None None
- Mussel Shell Only Subfossil (nacre chalky; periostracum largely missing; shell edges chipped or cracked)
- ☐ Mussel Shell Only Weathered Dead (nacre not glossy; periostracum starting to flake off; algae and/or marl on inside of shell if shell is exposed to water)
- ☐ Mussel Shell Only Fresh Dead (nacre intact and glossy; periostracum intact; perhaps soft tissue present; shell halves often joined by hinge ligament)
- ☐ Living Mussels

Shell Only Species and Numbers:

Living Species and Numbers:

Carp present



Date: 9,29,23 Drawdown Date 79
Arrive Time: 0730 Depart Time: 1005
Staff: Freiburger
Staff Gage Reading 7.31 Time 0742
Optic Viewer Time
Weather:
Air Temperature 53°F/ Sunny
Water Temperature
Water Clarity (i.e. clear, opaque, turbid, muddy) Clight turbidity in impoundment  discharge clear + no odor
Detail Actions Taken (i.e. details on gate adjustments).
no action to op taken on gate opening
Other:
Other:  Scom on Surface of water around in take  Flow at Swain's Park at 0846 / Flow at Woong
Flow at Swam's Park at 0846 / Flow at Noones
Flow at Swain's Park at 0846   Flow at Nooney  Depth (0.48, 0.38, 0.48) = $\overline{y}$ : 0.45 depth  19.725, 25.05 23.58: 22.78 s  Communication with Others at Project Site:  25'x 0.45'x 1.07: 12.03 KFs x 0.85 = 10.2 CFs
Communication with Others at Project Site:
Photo Log: Shot down to discharge Y Looking Upstream to Dam Y Dam
Looking East Raisin River <u>Y</u> Looking Upstream to Kedron <u>X</u>
Other: Staff gage, Screw gate, Mooney Dam, stranked Survey, Al photos
1.
Recorder: Park

#### **Appendix B: Daily Reporting Form**

#### Project Information

Project name:

Waterbody: River Raisin

Dam/Reservoir name: Brooklyn

Stream Group:

County: Jacks

#### Rescue Operation Information

Surveyor names:

Survey date: 8.2930

Area surveyed (acres): 4 acres

Time searched (minutes x number of surveyors): | x 60 = 60 minutes

Water temperature (°F): -

Air temperature (°F): 53°F

Visibility (cm): 3' deep in impoundment water clarity

Substrate composition(s): S.14

Describe any deviations from Drawdown Protocol (if applicable):

NIL

Describe any access/safety issues:

Floculent Silt

#### Other relevant observations:

Water contined to improved ment behind dom
approx 2' deep with exception imprediately behind dam
at 5+'. Silt moving upstream in Channel but settles
out impoundment. Channel going upstream to shallow 34
to Kayak & Silt is unable to walk on
Mostly Water

#### Results

Evidence of Mussels:

- M None
- ☐ Mussel Shell Only Subfossil (nacre chalky; periostracum largely missing; shell edges chipped or cracked)
- ☐ Mussel Shell Only Weathered Dead (nacre not glossy; periostracum starting to flake off; algae and/or marl on inside of shell if shell is exposed to water)
- ☐ Mussel Shell Only Fresh Dead (nacre intact and glossy; periostracum intact; perhaps soft tissue present; shell halves often joined by hinge ligament)
- ☐ Living Mussels

Shell Only Species and Numbers:

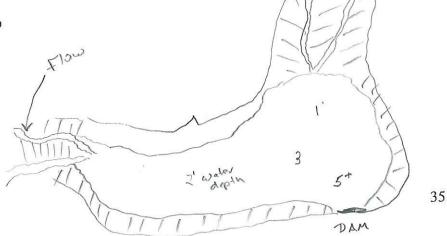
Living Species and Numbers:

Carp present in impoundment + Small pantish

Use separate page for site sketch and include search area, locations of shells and live mussels, and location and direction of photos.

#### Required Attachments

- 1. Location Map
- 2. Photo Log



Brookly Drawdown Log Drawdown Porle 21 arrive time 0703 Dopart Time 8.21-23 (Pate) Stoff Emburger SG Reading 4.24 6.81 ptic Viewer -7.14/26.40 0622/ 1519 Air Temp 460F/ TEST 710F 10 Temp - 180F larity impound ment 1 closely Strew Water 1' Clarity No odor clarity at 1521 water clear in impoundment, standischerge + Swins Park Action Taken: 1.0 -> 0.98 at 0712 Closed gate 2 cranks From opened gate I crank From 03-1521 0.98 -> 0.99 at Flows taken at Swain's Pack Flow = 19.11 Sec. 11 25' x 0.45' x 1, 27 = 14, 28 c fs Depta 0.5'

Photo Log Shot to discharge X looking upstroom to Dom X

Looking east \_\_\_\_ looking upstroom to Dom X

Other: Staff aggs comp

Other: Staff gage, swew gale, photo downstream of bridge at Swain's Park

12.14 CFS

Recorder: frehr

Date: 8-30-2123 Drawdown Date
Arrive Time: 5:45pm Depart Time: 5:45pm
Staff: Losee
Staff Gage Reading 6.67  Optic Viewer 6.78  Time 5:18 pm
Optic Viewer 6.78 Time 5:18 pm
Weather:
Air Temperature
Water Temperature
Water Clarity (i.e. clear, opaque, turbid, muddy)
Detail Actions Taken (i.e. details on gate adjustment):
pore
Other:
- Observed fish in pools - Saw I turtle
- Can / 1 11
out totle
Communication with Others at Project Site:
pare
Photo Log: Shot down to discharge Looking Upstream to Dam
Looking East Raisin River Looking Upstream to Kedron
Other:
Recorder: Love

### Project Information

Project name:

Waterbody: River Raisin

Dam/Reservoir name: Browleigh

Stream Group:

County: Jackson

### Rescue Operation Information

Surveyor names: Free burger

Survey date: 8.31.23

Area surveyed (acres): 3 acres in impoundment & Ewain's Park

Time searched (minutes x number of surveyors): /x 60 = 60 minutes

Water temperature (°F): - / 78°F @ 1501

Air temperature (°F): 46°F

Visibility (cm): 1' clarity in stream + impounded

Substrate composition(s): Silt, I, brows peat

Describe any deviations from Drawdown Protocol (if applicable):

N/N

Describe any access/safety issues:

Deep Silt

Evidence of Mussels:

- M None
- Mussel Shell Only Subfossil (nacre chalky; periostracum largely missing; shell edges chipped or cracked)
- ☐ Mussel Shell Only Weathered Dead (nacre not glossy; periostracum starting to flake off; algae and/or marl on inside of shell if shell is exposed to water)
- ☐ Mussel Shell Only Fresh Dead (nacre intact and glossy; periostracum intact; perhaps soft tissue present; shell halves often joined by hinge ligament)
- ☐ Living Mussels

Shell Only Species and Numbers:

Living Species and Numbers:

Fish confined to pool near dam

12 corp soen + approx. 100 BL6-3-7"

Use separate page for site sketch and include search area, locations of shells and live mussels, and location and direction of photos.

## Required Attachments

- 1. Location Map
- 2. Photo Log



17/11 dewatered

Date: $9.1.23$ Drawdown Date $22$
Arrive Time: Depart Time:
Staff: Freibulger
Staff Gage Reading <u>८,४४</u> Time <u>0807</u>
Optic Viewer
Weather:
Air Temperature 49°F
Water Temperature 61.7°F
Water Clarity (i.e. clear, opaque, turbid, muddy) Clean in impoundment + stre
Detail Actions Taken (i.e. details on gate adjustment):
Eurbidity cortain installed downstrain
Other:
Communication with Others at Project Site:
Photo Log: Shot down to discharge \(\frac{}{}\) Looking Upstream to Dam \(\frac{\times}{}\)
Looking East Raisin River X Looking Upstream to Kedron X
Other: Staff gage, photos of stranded Fish
Recorder: Freiburger

### Project Information

Project name:

Waterbody: River Reisin

Dam/Reservoir name: Brooklyn

Stream Group:

County: Jack con

## Rescue Operation Information

Surveyor names: Freiburge

Survey date: 9.1.23

Area surveyed (acres): 3

Time searched (minutes x number of surveyors): 1 x 6 = 60 minutes

Water temperature (°F):

Air temperature (°F): 49°

Visibility (cm): Clear impoundment + stream

Substrate composition(s): 5,11

Describe any deviations from Drawdown Protocol (if applicable):

NIN

Describe any access/safety issues:

Deep silt

Evidence of Mussels:

- None None
- Mussel Shell Only Subfossil (nacre chalky; periostracum largely missing; shell edges chipped or cracked)
- ☐ Mussel Shell Only Weathered Dead (nacre not glossy; periostracum starting to flake off; algae and/or marl on inside of shell if shell is exposed to water)
- ☐ Mussel Shell Only Fresh Dead (nacre intact and glossy; periostracum intact; perhaps soft tissue present; shell halves often joined by hinge ligament)
- ☐ Living Mussels

Shell Only Species and Numbers:

Living Species and Numbers:

Use separate page for site sketch and include search area, locations of shells and live mussels, and location and direction of photos.

## Required Attachments

- 1. Location Map
- 2. Photo Log

Date: $9.2.23$ Drawdown Date $23$
Arrive Time: Depart Time://00
Staff: Freiburger
Staff Gage Reading 6. 27/6.35 Time 0819/0935
Optic Viewer
Weather:
Air Temperature 60°F
Water Temperature 64.90 F
Water Clarity (i.e. clear, opaque, turbid, muddy) water in impoundment toubid  1946 at dam clear just upstream  1946 at dam clear just upstream  1946 at dam clear just upstream  1040 carp - No water odor
Moved cluice gate down 2 too cranks 0.99 - 0.97 @ 0820
Moved cluice gate down 2 to crank, 0.99 - 0.97 @ 0820 Moved sluice gate up 1 croak From 0.97 - 0.98 @ 0940
Other: No odor
Communication with Others at Project Site:
Photo Log: Shot down to discharge $\underline{\hspace{1cm}}$ Looking Upstream to Dam $\underline{\hspace{1cm}}$
Looking East Raisin River $\underline{\hspace{1cm}}^{\hspace{1cm}}$ Looking Upstream to Kedron $\underline{\hspace{1cm}}^{\hspace{1cm}}$
Other: State gage, Swains pork
Recorder: <u>freelup</u>

### **Project Information**

Project name:

Waterbody: River Raisin

Dam/Reservoir name: Blooklyn Dom

Stream Group:

County:

## Rescue Operation Information

Surveyor names:

Freiburger

Survey date:

9.2.23

Area surveyed (acres): \ acre

Time searched (minutes x number of surveyors): 1 x 30 = 30 minutes

Water temperature (°F): 64,9°F

Air temperature (°F):

601-

Visibility (cm): turbed at dam

Substrate composition(s):

Describe any deviations from Drawdown Protocol (if applicable):

N/A

Describe any access/safety issues:

Deep Silt

Evidence of Mussels:

- M. None
- ☐ Mussel Shell Only Subfossil (nacre chalky; periostracum largely missing; shell edges chipped or cracked)
- ☐ Mussel Shell Only Weathered Dead (nacre not glossy; periostracum starting to flake off; algae and/or marl on inside of shell if shell is exposed to water)
- ☐ Mussel Shell Only Fresh Dead (nacre intact and glossy; periostracum intact; perhaps soft tissue present; shell halves often joined by hinge ligament)
- ☐ Living Mussels

Shell Only Species and Numbers:

Living Species and Numbers:

Use separate page for site sketch and include search area, locations of shells and live mussels, and location and direction of photos.

## Required Attachments

- 1. Location Map
- 2. Photo Log



Date: 9.3.25 Drawdown Date 24
Arrive Time: 6810 Depart Time: 1/05
Staff: Freiburger
Staff Gage Reading 6.2 6.19 Time 0815 10946
Staff Gage Reading         6.2 6.19         Time         6815 6946           Optic Viewer         7.15 7 7.17         Time         6822 6919
Air Temperature 66 F Vener of sediment on
Water Temperature 69.8°F  Water Clarity (i.e. clear, opaque, turbid, muddy)  Detail Actions Taken (i.e. details on gate adjustment):
Water Clarity (i.e. clear, opaque, turbid, muddy) impoundment moung sitt however less
Detail Actions Taken (i.e. details on gate adjustment):
Moved Sluce gate screw down From 0.98 > 0.95 (2 cranks) e 0823 Moved Sluce gate screw down From 0.95 > 0.94 (1 crank) e 1000
Moved Sluce gate sever and trom 0.95 -> 0.94 (1 event) e 1000
· ·
Other:
No odor
Communication with Others at Project Site:
Photo Log: Shot down to discharge \( \times \) Looking Upstream to Dam \( \times \)
Looking East Raisin River Looking Upstream to Kedron
Other: Swain's park, sluice gale scien before + after
Recorder: July

Drawdon Date 24 9.3.23

# Project Information

Project name:

Waterbody: Rover Raisin

Dam/Reservoir name: Brooklyn impoondment

Stream Group:

County:

# Rescue Operation Information

Surveyor names: Fro, buge

Survey date: 9.3.23

Area surveyed (acres): \ \acres

Time searched (minutes x number of surveyors): \ Y 60 = CO minutes

Water temperature (°F): 69.8°C

Air temperature (°F): 66°F

Visibility (cm):

Substrate composition(s): 5.14

Describe any deviations from Drawdown Protocol (if applicable):

NIA

Describe any access/safety issues:

Deep S.14

Evidence of Mussels:

- M None
- ☐ Mussel Shell Only Subfossil (nacre chalky; periostracum largely missing; shell edges chipped or cracked)
- ☐ Mussel Shell Only Weathered Dead (nacre not glossy; periostracum starting to flake off; algae and/or marl on inside of shell if shell is exposed to water)
- ☐ Mussel Shell Only Fresh Dead (nacre intact and glossy; periostracum intact; perhaps soft tissue present; shell halves often joined by hinge ligament)
- ☐ Living Mussels

Shell Only Species and Numbers:

Living Species and Numbers:

Use separate page for site sketch and include search area, locations of shells and live mussels, and location and direction of photos.

Required Attachments

1. Location Map
2. Photo Log

1. Location Map
3. Photo Log

1. Location Map
4. Photo Log

2. Photo Log

3. Photo Log

4. Photo Log

Dam

Date: 9, 4, 23 Drawdown Date 9,4,3 25
Arrive Time: 0920 Depart Time: //05
Staff:
Staff Gage Reading 6,48 / 6,48 Time 6923 /1023
Optic Viewer Time
Weather:
Air Temperature 79° F
Water Temperature 73,9°F
Water Clarity (i.e. clear, opaque, turbid, muddy) - come seament moving in channel in impound ment of heavise all clear
Detail Actions Taken (i.e. details on gate adjustment):
oristative electronic
- No action taken on gale
- No odor
~ No 0001
Other:
Other.
A Little Outhors at Displact Sites
Communication with Others at Project Site:
Photo Log: Shot down to discharge Y Looking Upstream to Dam X
M. M
Looking East Raisin River Y Looking Upstream to Kedron Y
Other: Staff gage
Pararder: En bullate

9.4.23

### **Project Information**

Project name:

Waterbody: River Raisin

Dam/Reservoir name: Brooklyn Impoundment

Stream Group:

County: ) ackson

## Rescue Operation Information

Surveyor names: Frei burger

Survey date: 9.4.20

Area surveyed (acres): / acce

Time searched (minutes x number of surveyors):  $1 \times 30 = 30$  must be

Water temperature (°F): 73.9°F

Air temperature (°F): 74° F

Visibility (cm):

Substrate composition(s): 511

Describe any deviations from Drawdown Protocol (if applicable):

NIV

Describe any access/safety issues:

Deep Silt

Other relevant observations:

Fish appear to be comfined to forebay area

Evidence	of Mussel	s:
----------	-----------	----

- None None
- ☐ Mussel Shell Only Subfossil (nacre chalky; periostracum largely missing; shell edges chipped or cracked)
- ☐ Mussel Shell Only Weathered Dead (nacre not glossy; periostracum starting to flake off; algae and/or marl on inside of shell if shell is exposed to water)
- ☐ Mussel Shell Only Fresh Dead (nacre intact and glossy; periostracum intact; perhaps soft tissue present; shell halves often joined by hinge ligament)
- ☐ Living Mussels

Shell Only Species and Numbers:

### Living Species and Numbers:

Use separate page for site sketch and include search area, locations of shells and live mussels, and location and direction of photos.

## Required Attachments

1. Location Map

2. Photo Log

35

FIOW

Date: 9.5.23	Drawdown Da	te <u>26</u>			
Arrive Time: 0700	Depart Time:	0930			
Staff: 6,20 Freibu	4				
Staff Gage Reading <u>6.20</u>	Time	0706	. 15-		
Optic Viewer	Time	0621			
Weather:					
Air Temperature	8°E				
Water Temperature	73.5°F	4			
Water Clarity (i.e. clear,	opaque, turbid, mudd	y) Clear at Swa	ns, furbid at	day in	river
Detail Actions Taken (i.e. details	on gate adjustment):				
Cranked down gate Crankel down gate	1 Crank From	0.94 ->0	.93 0 0	017(	
Crankel down gate	1 Crank From	n 0.93 -> 0	.92 € 0	735	
-	F				
	į.	*			
Others	1.5	ř.			
Other:			a.*		
Communication with Others at	Project Site:				
Photo Log: Shot down to disch	arge <u>X</u> Loc	king Upstream to	Dam <u>X</u>	` 	
Looking East Raisin	River X Loc	king Upstream to	Kedron)	<u>r</u>	
Other: Staff	= gage, Swains	pork			
,					
Recorder: Inalain					

### **Project Information**

Project name:

Waterbody:

River Raisin

Dam/Reservoir name: Brooklyn Impound ment

Stream Group:

Jackson County:

## Rescue Operation Information

Surveyor names: Freeburger

Survey date: 9.5.23

Area surveyed (acres):

1 acre

Time searched (minutes x number of surveyors): 1x 30. 20 minutes

Water temperature (°F): 73.5°F

Air temperature (°F): 68°F

Visibility (cm): Water carrying sitt in river above dom, turbed below dam, clear

Substrate composition(s): <1+

Describe any deviations from Drawdown Protocol (if applicable):

NIA

Describe any access/safety issues:

Deep Rill

Evidence of Mussels:

- M None
- ☐ Mussel Shell Only Subfossil (nacre chalky; periostracum largely missing; shell edges chipped or cracked)
- ☐ Mussel Shell Only Weathered Dead (nacre not glossy; periostracum starting to flake off; algae and/or marl on inside of shell if shell is exposed to water)
- ☐ Mussel Shell Only Fresh Dead (nacre intact and glossy; periostracum intact; perhaps soft tissue present; shell halves often joined by hinge ligament)
- ☐ Living Mussels

Shell Only Species and Numbers:

Living Species and Numbers:

Small Fish (minnow spp.)

No Fish Stranded

Use separate page for site sketch and include search area, locations of shells and live

mussels, and location and direction of photos.

## Required Attachments

- 1. Location Map
- 2. Photo Log

Date: 9.6.23 Drawdown Date \( \alpha \)/
Arrive Time: 0650 / 1410 Depart Time: 0900/ 1720
Staff: Freiburger
Staff Gage Reading 6.54 6.68 Time 0700 / 1621
Optic Viewer 6.86/ 6.70 Time 1622/ 1622
Weather: Cloudy & breezy
Air Temperature 70°F / 82°F
Water Temperature 74.4° F
Water Clarity (i.e. clear, opaque, turbid, muddy) Water Clarity (i.e. clear, opaque, turbid, muddy) Water Clarity (i.e. clear, opaque, turbid, muddy) Water Clear in impoundment to discharge not Sediment mounts in channel  Detail Actions Taken (i.e. details on gate adjustment):
Turned crank up (opened) I time From 0.92 -> 0.93
Turned crank up (opened) I time from 0.92 -> 0.93 Turnel crank up (opened) I time from 0.93 -> 0.95 @ 1623 No odor
Other:
NA
Communication with Others at Project Site:
Photo Log: Shot down to discharge \( \sum_{\text{\constraint}} \) Looking Upstream to Dam \( \sum_{\text{\constraint}} \)
Looking East Raisin River V Looking Upstream to Kedron V
Other: Staff gage, Sluice gate Screw, Stranded Fish
Recorder: <u>Inerlange</u>

### **Project Information**

Project name:

Waterbody: River Raisin

Dam/Reservoir name: Brooklyn In poundment

Stream Group:

County: ) ackson

## Rescue Operation Information

Surveyor names: Fre burger

Survey date: 9.6.23

Area surveyed (acres): / ave

Time searched (minutes x number of surveyors): /x 60 - 60 minutes

Water temperature (°F): 74.9°F

Air temperature (°F): 70° F

Visibility (cm): Clear, no Sediment moving

Substrate composition(s):

Describe any deviations from Drawdown Protocol (if applicable):

N/A

Describe any access/safety issues:

Deep Silt

Other relevant observations:

MA

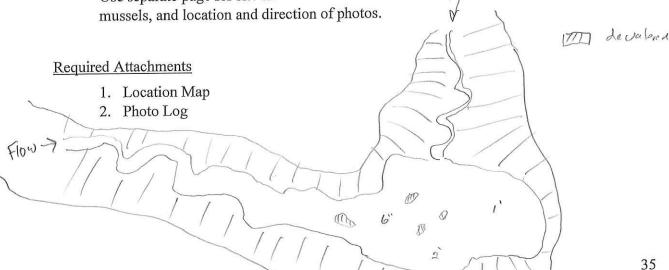
Evidence of Mussels:

- M None
- ☐ Mussel Shell Only Subfossil (nacre chalky; periostracum largely missing; shell edges chipped or cracked)
- ☐ Mussel Shell Only Weathered Dead (nacre not glossy; periostracum starting to flake off; algae and/or marl on inside of shell if shell is exposed to water)
- ☐ Mussel Shell Only Fresh Dead (nacre intact and glossy; periostracum intact; perhaps soft tissue present; shell halves often joined by hinge ligament)
- ☐ Living Mussels

Shell Only Species and Numbers:

Living Species and Numbers:

Use separate page for site sketch and include search area, locations of shells and live



soliment moving

Date: 9,7,23 Drawdown Date	e <u>28</u>
Arrive Time: Depart Time:	0830
Staff: Freiburger	
Staff Gage Reading 6.84 / 7.13 Time	to 0708/1942
Staff Gage Reading $6.84 / 7.15$ Time _Optic Viewer 6.43 / Time	0623 / 1927
Weather:	
Air Temperature CGF	
Water Temperature 71,4	
Water Clarity (i.e. clear, opaque, turbid, muddy)	Clear
Detail Actions Taken (i.e. details on gate adjustment):	
2 cranks gate up From 0.9 3 cranks gale up. No tap	25 -> 0,97 Q 6700 e measure e 1945
Other: Removed weeds on trash r	ack
Communication with Others at Project Site:	
	ting Upstream to Dam
Recorder: <u>Iresbury</u>	

### Project Information

Project name:

Waterbody: River Raisin

Dam/Reservoir name: Brooklyn Dam

Stream Group:

County: Jackson

## Rescue Operation Information

Surveyor names:

Survey date: 9.7.23

Area surveyed (acres): / acre

Time searched (minutes x number of surveyors): 1 x 60 = 60 minutes

Water temperature (°F): 7/,40F

Air temperature (°F): 66°F

Visibility (cm): Clean in impoundment + stream

Substrate composition(s): 5.11

Describe any deviations from Drawdown Protocol (if applicable):

NA

Describe any access/safety issues:

Deep silt

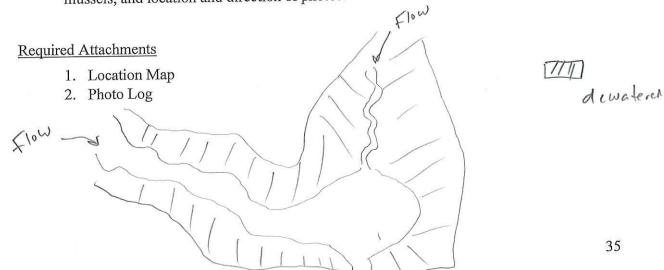
Evidence of Mussels:

- None None
- ☐ Mussel Shell Only Subfossil (nacre chalky; periostracum largely missing; shell edges chipped or cracked)
- ☐ Mussel Shell Only Weathered Dead (nacre not glossy; periostracum starting to flake off; algae and/or marl on inside of shell if shell is exposed to water)
- ☐ Mussel Shell Only Fresh Dead (nacre intact and glossy; periostracum intact; perhaps soft tissue present; shell halves often joined by hinge ligament)
- ☐ Living Mussels

Shell Only Species and Numbers:

Living Species and Numbers:

Use separate page for site sketch and include search area, locations of shells and live mussels, and location and direction of photos.



Date: 9.8.23	Drawdown Date	<u>29</u>	•
Arrive Time: 0930	Depart Time:		-
Staff: Fre buyger / Fuguson			e.i
Staff Gage Reading 6.52	Time	0953	
Optic Viewer 6.85	Time	0924	
Weather:			
Air Temperature 60°F		a	
Water Temperature 69,40 F	=	*	
Water Clarity (i.e. clear, opaqu	ue, turbid, muddy) _	silt Moving in at discharge to	impoundment, street
Detail Actions Taken (i.e. details on ga	ite adjustment):	at alsonary +0	7612
adjusted crank down 1 +	to close gate	From 1.0 >	0,99 @ 0956
			9
		é	
Other:			
1			
Communication with Others at Proje	ect Site:		
			a 7
Photo Log: Shot down to discharge		ng Upstream to Dam	<u>×</u>
Looking East Raisin Rive	r <u>X</u> Looki	ng Upstream to Kedro	on <u>K</u>
Other: Staff gag	e, Swain's F	Park	
Recorder: July			

### Project Information

Project name:

Waterbody: River Raisin

Dam/Reservoir name: Brook 14 n

Stream Group:

Jackson County:

## Rescue Operation Information

Surveyor names: Frei burge

9.8.23 Survey date:

Area surveyed (acres): / aue

14 60 minutes = 60 minutes Time searched (minutes x number of surveyors):

Water temperature (°F): 69.4°F

Air temperature (°F): 60°F

Visibility (cm): turbed in impoundment + Stream below dam

Substrate composition(s): 5141

Describe any deviations from Drawdown Protocol (if applicable):

NA

Describe any access/safety issues:

Deep Floculant silt

Evidence of Mussels:

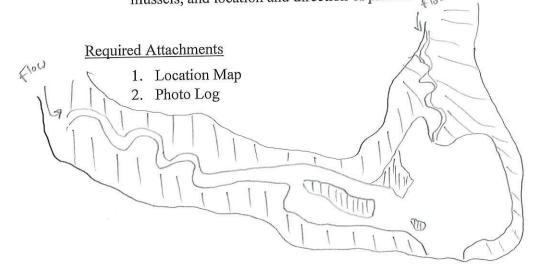
- None None
- Mussel Shell Only Subfossil (nacre chalky; periostracum largely missing; shell edges chipped or cracked)
- ☐ Mussel Shell Only Weathered Dead (nacre not glossy; periostracum starting to flake off; algae and/or marl on inside of shell if shell is exposed to water)
- ☐ Mussel Shell Only Fresh Dead (nacre intact and glossy; periostracum intact; perhaps soft tissue present; shell halves often joined by hinge ligament)
- ☐ Living Mussels

Shell Only Species and Numbers:

Living Species and Numbers:

2 carp swimming

Use separate page for site sketch and include search area, locations of shells and live mussels, and location and direction of photos.



Date: 9,9,23 Drawdown Date 30	
Arrive Time: Depart Time:	
Staff: Fre burger	<del></del>
Staff Gage Reading	8
Optic Viewer Time	
Weather:	
Air Temperature	
Water Temperature 72.3°F	
Water Clarity (i.e. clear, opaque, turbid, muddy)	lear, discharge furbid 1' secchi
The state of the state of the second to the	Swam's park slightly
Opened sluce gate screw 1 crank From 1.0 ->  R additional cranks open e 1447 closed 2 cro	1.01 bottom vell  1.01 bottom vell  1.01 bottom vell
Other: No odor	
Communication with Others at Project Site:	
Photo Log: Shot down to discharge Y Looking Upstream to Dam Looking East Raisin River Y Looking Upstream to Ked Other: Swain's Port Street Gale Screet	
Recorder: <u>Inchery</u>	

#### Project Information

Project name:

Waterbody: River Raisin

Dam/Reservoir name: Brooklyn

Stream Group:

County: Jackson

### Rescue Operation Information

Surveyor names: Fre, burger

Survey date: 9.9.23

Area surveyed (acres): | are

Time searched (minutes x number of surveyors): 60 y 1 = 60 musule

Water temperature (°F): 72.3° €

Air temperature (°F): 68°F

Visibility (cm): clear impound ment

Substrate composition(s): 511

Describe any deviations from Drawdown Protocol (if applicable):

NIX

Describe any access/safety issues:

doep Flocculent Silt

Other relevant observations:

20

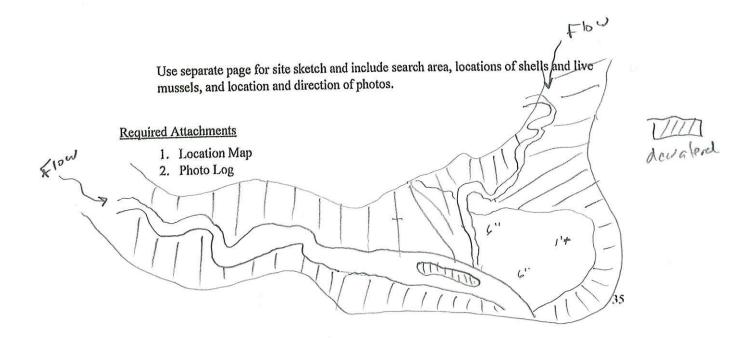
Evidence of Mussels:

- M None
- Mussel Shell Only Subfossil (nacre chalky; periostracum largely missing; shell edges chipped or cracked)
- ☐ Mussel Shell Only Weathered Dead (nacre not glossy; periostracum starting to flake off; algae and/or marl on inside of shell if shell is exposed to water)
- Mussel Shell Only Fresh Dead (nacre intact and glossy; periostracum intact; perhaps soft tissue present; shell halves often joined by hinge ligament)
- ☐ Living Mussels

Shell Only Species and Numbers:

Living Species and Numbers:

No Fish observed



Date: 9,10,23 Drawdown Date 21
Arrive Time: Depart Time:
Staff: Freshorge!  Staff Gage Reading 5.21 /6.0? Time 0950 /18/5  Ontic Viewer 7.20  Time 0924 - reading mud flat
Staff Gage Reading <u>5.21 / 6.0?</u> Time <u>0450 / 1815</u>
Optic Viewer 7,20 Time 8924 - reading mud Flat  Newstern below gage
Weather:
Air Temperature 58°F
Water Temperature 66.7°F
Water Clarity (i.e. clear, opaque, turbid, muddy) -tubid sitt moving in channel
Detail Actions Taken (i.e. details on gate adjustment):
turned sluce gate screw 1 turn - very slightly toobid at Swains Park to open gate at 0952
6 turns to open at
Other:
No odor
Communication with Others at Project Site:
Photo Log: Shot down to discharge Y Looking Upstream to Dam Y
Looking East Raisin River Looking Upstream to Kedron
Other: Sluce gate screet, Swains Park
Other.
Recorder: Fie buggy

### Project Information

Project name:

Waterbody: River Raisin

Dam/Reservoir name: Brooklyn

Stream Group:

County: Jackson

### Rescue Operation Information

Surveyor names: Fre. bugger

Survey date: 9.10.23

Area surveyed (acres): \ acre

Time searched (minutes x number of surveyors): 60 money

Water temperature (°F): 64.7

Fish at night

Air temperature (°F): 520

Visibility (cm): imposed of Flowing Stream

Substrate composition(s):

51/1

1900- 2100

Describe any deviations from Drawdown Protocol (if applicable):

UK

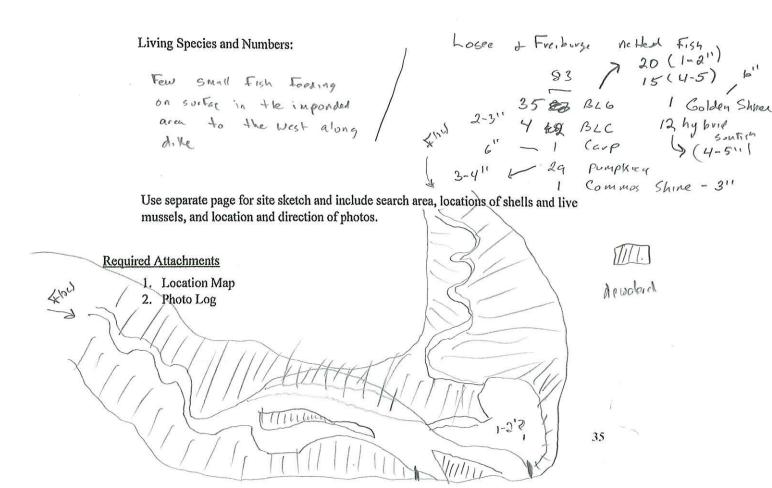
Describe any access/safety issues:

Decp Silt

Evidence of Mussels:

- M None
- ☐ Mussel Shell Only Subfossil (nacre chalky; periostracum largely missing; shell edges chipped or cracked)
- ☐ Mussel Shell Only Weathered Dead (nacre not glossy; periostracum starting to flake off; algae and/or marl on inside of shell if shell is exposed to water)
- Mussel Shell Only Fresh Dead (nacre intact and glossy; periostracum intact; perhaps soft tissue present; shell halves often joined by hinge ligament)
- ☐ Living Mussels

Shell Only Species and Numbers:



Date: 9.11.23 Drawdown Date 27712 32
Arrive Time: 1000 Depart Time: 1916
Staff: Freiburger / Con Walterhous
Staff Gage Reading 5.86 5.98 5.48 Time 1114 5766 1346
Optic Viewer _ 2.80 - gage numbers Time _ 1100
Weather:
Air Temperature 68° F
Water Temperature
Water Clarity (i.e. clear, opaque, turbid, muddy) turbid silt moving in impounded  Aischarge less turbid than last night  Detail Actions Taken (i.e. details on gate adjustment): Swain's able to see bottom - sid laying  Moved Staff gage From west east rail to west rail
opener stoice gate scien at 1119 From 1.02 > 1.04 - 1.05 e 1230
Seeded exposed banks w/rye, on Dan's property
Other:
No odor
Communication with Others at Project Site:
Photo Log: Shot down to discharge Looking Upstream to Dam
Looking East Raisin River <u>K</u> Looking Upstream to Kedron <u>K</u>
Other: proto of Swain's Park & Sluice gale
Recorder: Free buyage

#### Project Information

Project name:

Waterbody: River Raisin

Dam/Reservoir name: Brooklyn

Stream Group:

Jackson County:

#### Rescue Operation Information

Freiburger, Cory Walterhour Surveyor names:

Survey date:

ace > 2x 60 mintur = /120 minutes 1/2 Area surveyed (acres):

Time searched (minutes x number of surveyors):

Air temperature (°F): 69.2°F

Visibility (cm): I' in impoord ment

Substrate composition(s): pcal /511

Describe any deviations from Drawdown Protocol (if applicable):

NA

## Describe any access/safety issues:

Doep Silt

#### Other relevant observations:

on Dan's property

#### Results

#### Evidence of Mussels:

Marie

- ☐ Mussel Shell Only Subfossil (nacre chalky; periostracum largely missing; shell edges chipped or cracked)
- Mussel Shell Only Weathered Dead (nacre not glossy; periostracum starting to flake off; algae and/or marl on inside of shell if shell is exposed to water)
- Mussel Shell Only Fresh Dead (nacre intact and glossy; periostracum intact; perhaps soft tissue present; shell halves often joined by hinge ligament)
- ☐ Living Mussels

#### Shell Only Species and Numbers:

1 shell

Giant Floater

#### Living Species and Numbers:

Required Attachments

- 1. Location Map
- 2. Photo Log



\$10W

Date: 9.12.23	Drawdown Date 33
Arrive Time: 0630	Depart Time: 0265 0815
Staff: Freyborger	
Staff Gage Reading 6,82	Time
Optic Viewer	Time
Weather:	
Air Temperature	oot-
Water Temperature	20F
Water Clarity (i.e. clear, opa	que, turbid, muddy) <u>Clear at impoundment</u> , dische
Detail Actions Taken (i.e. details on	gate adjustment):
opened gate From 1,05	- 1.03 e 6705
Other:	
No oder or strand	el Fish
Communication with Others at Projection	ect Site:
Photo Log: Shot down to discharge	Looking Upstream to Dam
Looking East Raisin Rive	er V Looking Upstream to Kedron
Other: Sluve ga	te Sciew
Recorder: <u>Juliun</u>	

### Appendix B: Daily Reporting Form

#### Project Information

Project name:

Waterbody: River Rossing

Dam/Reservoir name: Brooklyn

Stream Group:

County: Jackson

#### Rescue Operation Information

Surveyor names: Freiburger

Survey date: 9.12.23

Area surveyed (acres): 0.25 acre

Time searched (minutes x number of surveyors): 1 y 30 = 30 minutes

Water temperature (°F):

Air temperature (°F):

Visibility (cm):

Substrate composition(s): pent/silt

Describe any deviations from Drawdown Protocol (if applicable):

NIA

Describe any access/safety issues:

Deep peat + silt

Other relevant observations:

#### Results

				11			
- 1	 1/1	(31)	che	111	MA	uss	1010

- X None
- ☐ Mussel Shell Only Subfossil (nacre chalky; periostracum largely missing; shell edges chipped or cracked)
- Mussel Shell Only Weathered Dead (nacre not glossy; periostracum starting to flake off; algae and/or marl on inside of shell if shell is exposed to water)
- Mussel Shell Only Fresh Dead (nacre intact and glossy; periostracum intact; perhaps soft tissue present; shell halves often joined by hinge ligament)
- D Living Mussels

Shell Only Species and Numbers:

Living Species and Numbers:

Use separate page for site sketch and include search area, locations of shells and live mussels, and location and direction of photos.

#### Required Attachments

- 1. Location Map
- 2. Photo Log

Date:9.13 '&3	Drawdown Date	34	
Arrive Time:	Depart Time:	1045	8
Staff: Freiburger			
Staff Gage Reading 7,4			
Optic Viewer 4.23	Time	921	
Weather:			
Air Temperature58°F			
Water Temperature63.5	٠٠١٦		
Water Clarity (i.e. clear, opaq	ue, turbid, muddy) _	Clear impondue.	et, distance & Swaine
Detail Actions Taken (i.e. details on ga	ate adjustment):		
opened gate From 1.08)	1.14 -> 5010	ats	
intoles sieme rack	plugged wip w/	debers	
Other: - debns removed for	on trash ra	ck + under	optic viewer
Fine sand covering botto	in of river	between	
discharge I Sodiment Curt	ain - some sma	11 Sond	
present behind in	dividual big eo	bbe at swar	Ryan (e
Communication with Others at Proje		2017 CN 4311 9	e v po w
,			
Photo Log: Shot down to discharge	<u>√</u> Looking	Upstream to Dam	Υ
Looking East Raisin River			<u></u>
Other: Slune ga			
J			
Recorder: Fresburg			

### Appendix B: Daily Reporting Form

#### Project Information

Project name:

Waterbody: River Raising

Dam/Reservoir name: Owoklyn

Stream Group:

County: Jack

#### Rescue Operation Information

Surveyor names: Fre. burger

Survey date: 9-13-23

Area surveyed (acres): 1.5 Gen;

Time searched (minutes x number of surveyors): 60 minutes

Water temperature (°F): 63.5

Air temperature (°F): 50° F

Visibility (cm): Cleer

Substrate composition(s): 5.11

Describe any deviations from Drawdown Protocol (if applicable):

NIA

Describe any access/safety issues:

deep silt

Other relevant observations:

#### Results

Evidence of Mussels:

- N None
- ☐ Mussel Shell Only Subfossil (nacre chalky; periostracum largely missing; shell edges chipped or cracked)

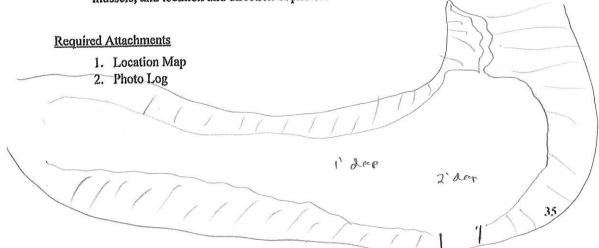
6.美数的类似的在1.45万万十两个种的发生的运动的运动的运动的运动的运动的,但是以1.5%在1.5%的现在分词,在1.5%的发生的主动的主动的主动的主动的主动

- Mussel Shell Only Weathered Dead (nacre not glossy; periostracum starting to flake off; algae and/or marl on inside of shell if shell is exposed to water)
- Mussel Shell Only Fresh Dead (nacre intact and glossy; periostracum intact; perhaps soft tissue present; shell halves often joined by hinge ligament)
- D Living Mussels

Shell Only Species and Numbers:

Living Species and Numbers:

Use separate page for site sketch and include search area, locations of shells and live mussels, and location and direction of photos.



Date: 9,14,83	Drawdown Date35	
Arrive Time: 1500	Depart Time: 6425	
Staff: Fre. burge		
Staff Gage Reading <u>L.25</u>	Time	
Optic Viewer 2.05	Time	
Weather:		
Air Temperature	F/cloudy	
Water Temperature	3 ∘ F	
Water Clarity (i.e. clear, opa	ique, turbid, muddy) Clear in impound me A-	slightly Lurbid
Detail Actions Taken (i.e. details on		at discharge o
ta 1.14 - 1.24 - 10 c	Cranks up at 1335	Swain's Park
optic viewer reading removed below;	mud flat one logs + debris	
Other: debris removed from	under optic viewer	
Communication with Others at Proje	ect Site:	
Photo Log: Shot down to discharge	Looking Upstream to Dam	_
Looking East Raisin Rive	er Y Looking Upstream to Kedron	-
Other: Sluire gal	le Scien, Swain's Park	
Recorder: Freiburger		

### Appendix B: Daily Reporting Form

#### Project Information

Project name:

Waterbody: River RAISIM

Dam/Reservoir name: Brookbyn

Stream Group:

County: Jackin

#### Rescue Operation Information

Surveyor names:

Frei burger

Survey date:

9.14.23

Area surveyed (acres): 1/2 acre - 1 man + 60 minutes / 60 minutes

Time searched (minutes x number of surveyors):

Water temperature (°F):

Air temperature (°F): 69°F

Visibility (cm):

Substrate composition(s): Peak

3.12

Describe any deviations from Drawdown Protocol (if applicable):

NIA

Describe any access/safety issues:

doep peat / silt wincon sol. daler

Other relevant observations:

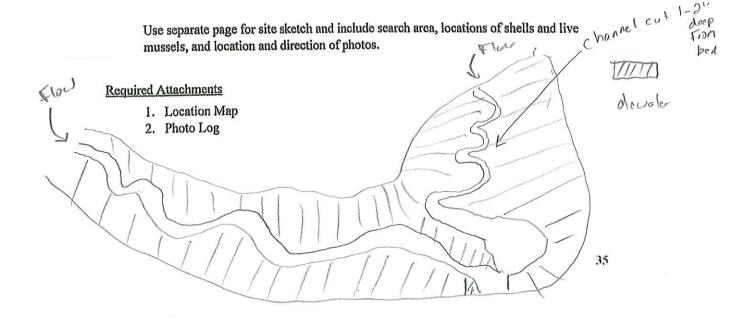
#### Results

Evidence of Mussels:

- None None
- ☐ Mussel Shell Only Subfossil (nacre chalky; periostracum largely missing; shell edges chipped or cracked)
- Mussel Shell Only Weathered Dead (nacre not glossy; periostracum starting to flake off; algae and/or marl on inside of shell if shell is exposed to water)
- Mussel Shell Only Fresh Dead (nacre intact and glossy; periostracum intact; perhaps soft tissue present; shell halves often joined by hinge ligament)
- Living Mussels

Shell Only Species and Numbers:

Living Species and Numbers:



Date: 9,15:23	Drawdown Date	36	e.
Arrive Time: 1840	Depart Time:		
Staff: Front orgel	THE ATTENDED THE CONTRACTOR OF THE PARTY OF	Fig.	
Staff Gage Reading 5.62	Time	1836	
Optic Viewer 2.44 \ Mud	Time	1529	-
Weather:	i e		
Air Temperature	POF Gunny		
Water Temperature	1		
Water Clarity (i.e. clear,	opaque, turbid, muddy)	SHY I'M IMP	and vert & Stream
Detail Actions Taken (i.e. details	on gate adjustment):		at day & swor
60 Cranks From	1,24-) 2.05		
No odor			
Other:			
Communication with Others at P	roject Site:		
Photo Log: Shot down to discha	rge Looking	Upstream to Dam	*
Looking East Raisin F	River Looking	Upstream to Kedron	
Other: Slove gal	e sowy branis	2011	
1			
Recorder:			

### Appendix B: Daily Reporting Form

#### Project Information

Project name:

Waterbody: River Raisin

Dam/Reservoir name: Brooklyn

Stream Group:

County:

### Rescue Operation Information

Surveyor names: Freiborg

Survey date: 9.15-23

Area surveyed (acres): 1/4 acre

Time searched (minutes x number of surveyors):

30 minuter

Water temperature (°I'): 68.1°F

Air temperature (°F): 69°F

Visibility (cm):

Substrate composition(s): 511+ /peat

Describe any deviations from Drawdown Protocol (if applicable):

Describe any access/safety issues:

More Silt

Other relevant observations:

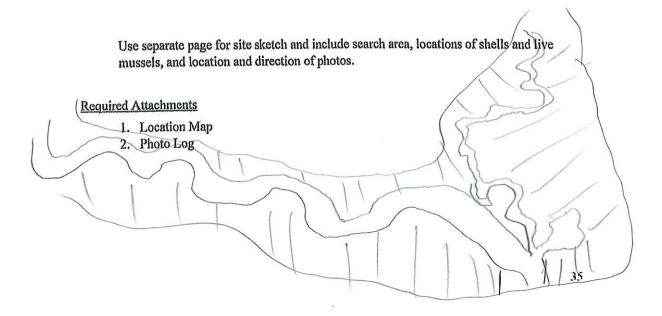
#### Results

Evidence of Mussels:

- None None
- Mussel Shell Only Subfossil (nacre chalky; periostracum largely missing; shell edges chipped or cracked)
- Mussel Shell Only -- Weathered Dead (nacre not glossy; periostracum starting to flake off; algae and/or marl on inside of shell is exposed to water)
- Mussel Shell Only Fresh Dead (nacre intact and glossy; periostracum intact; perhaps soft tissue present; shell halves often joined by hinge ligament)
- Living Mussels

Shell Only Species and Numbers:

Living Species and Numbers:



Date:9.	16.23	Drawdown Date	37	-
Arrive Time	: _ 0930	Depart Time:	1100	_
Staff: F	reiburger		The Color Supply on the Color Supply of the Co	-
Staff Gage F	Reading 5.77	Time	0923	mylecti de mylectico
Optic Viewe	er 2.55 (on mud)	Time	0826	promptomation.
Weather:				
Air	Temperature 60°F			
Wa	ter Temperature 58,8°C			
Wa	ter Clarity (i.e. clear, opaqu	e, turbid, muddy) _	Seament moving	in impoundment
Detail Actio	ons Taken (i.e. details on gat	e adjustment):		
Clean	ned debris off	intolde rack		amount at
10 c	coals From 2.05	→ 2.16		5 EES 50-50-74
Other:				
Communica	ation with Others at Project	Site:		
Photo Log:	Shot down to discharge	<u> </u>	Upstream to Dam	Υ
	Looking East Raisin River	Looking	Upstream to Kedron	<u> </u>
	Other: Swain's Pa	ء, (ر		
	1			
Recorder:	Freeling			

### Appendix B: Daily Reporting Form

#### Project Information

Project name:

Waterbody: Rover Raisin

Dam/Reservoir name: Gooklan

Stream Group:

County: Lackion

### Rescue Operation Information

Surveyor names: Freiborg gr

Survey date: 9.16.23

Area surveyed (acres): 1/4 acre

Time searched (minutes x number of surveyors): 60 moutes x 1 = 60

Water temperature (°F): 58.8°F

Air temperature (°F): 60°F

Visibility (cm): turbid - Few inches

Substrate composition(s): peat

Describe any deviations from Drawdown Protocol (if applicable):

No adjustment in gale removed debris from trash rack

Describe any access/safety issues:

deep peat /s.1+

Other relevant observations:

#### Results

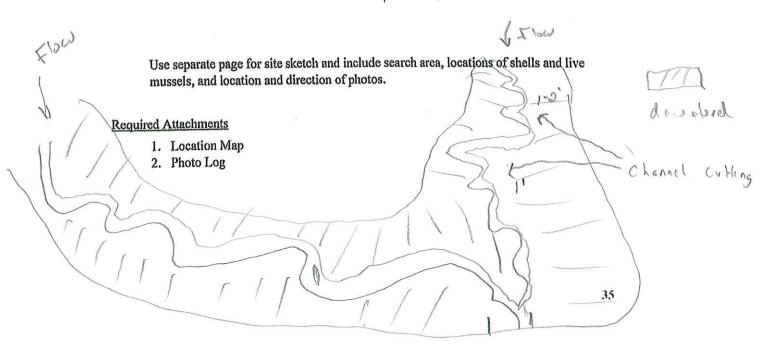
Evidence of Mussels:

- None None
- Mussel Shell Only Subfossil (nacre chalky; periostracum largely missing; shell edges chipped or cracked)
- Mussel Shell Only Weathered Dead (nacre not glossy; periostracum starting to flake off; algae and/or marl on inside of shell if shell is exposed to water)
- Mussel Shell Only Fresh Dead (nacre intact and glossy; periostracum intact; perhaps soft tissue present; shell halves often joined by hinge ligament)
- D Living Mussels

Shell Only Species and Numbers:

Living Species and Numbers:

No Fish observed in pockeds of water



	Date:
	Arrive Time: 0840 Depart Time: 1695
	Staff: Fredburger
	Staff Gage Reading 5.60 5.48 Time 0848 / 1030
	Optic Viewer 2.51 Time 0822  Weather: Over Sediment
	Weather: Denecr of water over sediment
	Air Temperature56° F
	Water Temperature 61,30F
	Water Clarity (i.e. clear, opaque, turbid, muddy) es sightly toubid in impound ment,
	Detail Actions Taken (i.e. details on gate adjustment):
	clear debis from trash rack inevence in toutedity
,	1 and 1 de
_	opened gate
	Other:
	No stranded Fish or mussel's
	Scarchel 30 minute = 1/8 acre
	Communication with Others at Project Site:
	Photo Log: Shot down to discharge $\underline{\vee}$ Looking Upstream to Dam $\underline{\vee}$
	Looking East Raisin River V Looking Upstream to Kedron V

Recorder: July

Date: 9.18.23 Drawdov	vn Date <u>39</u>
Arrive Time: 1330 Depart T	
Staff: Freiburger / Losee	
Staff Gage Reading 5.26	ime 1336
Optic Viewer	ime
Weather:	
Air Temperature 64°F/ Cloudy	
Water Temperature も2° 下	
Water Clarity (i.e. clear, opaque, turbid, r	nuddy) sift/Moving
Detail Actions Taken (i.e. details on gate adjustme	ent):
Cleaned trash rack	
NIA	
V Occase track soul to	the west - 30 minds search
in opened trash ract	The second secon
Other:	
Communication with Others at Project Site:	
_	
Photo Log: Shot down to discharge \(\frac{\frac{1}{2}}{2}\)	Looking Upstream to Dam Y
Looking East Raisin River	Looking Upstream to Kedron
Other: Swain's Park	(32)
Recorder: Fre. bon	
	5///3

Date: 9.19.23	Drawdown Date <u>46</u>
Arrive Time:	Depart Time:
Staff: Fre.burger	
Staff Gage Reading 2.95	Time
Optic Viewer 0,23	Time
Weather:	
Air Temperature るる。	<u>r</u>
Water Temperature57	o F
Water Clarity (i.e. clear, opace Detail Actions Taken (i.e. details on g	que, turbid, muddy) <u>Silt at impoundment</u> , dischard pent - 1-2" visibility Sunnate adjustment):
No action on gat	e on screen
h) - 41	g completely open - 30 minute Search
Notice rge beginning	to sprout 2-3" Last on impound ment toe
Other:	
	e odor at discharge
water below optic	viewer now - was sediment gestroday
Communication with Others at Proje	ct Site:
Photo Log: Shot down to discharge	X Looking Upstream to Dam
Looking East Raisin River	
Other: Swains	Pa/K
Recorder: Fieiburger	San
£10M	11/1/ 1.5' cut

Date: 9.21.23 Drawdown Date 42
Arrive Time: Ogu Depart Time: 1030
Staff: Fre busy or
Staff Gage Reading 63°F 2.76 Time 0920
Optic Viewer <u>0,37</u> Time <u>0723</u>
Weather:
Air Temperature <u>63°F / Sunny</u>
Water Temperature65° F
Water Clarity (i.e. clear, opaque, turbid, muddy) + torbid however cleans water thro
Detail Actions Taken (i.e. details on gate adjustment):  Ascherge, toobidity in impound Ment allows 3-4", toobid at Suan's
No action taken to Clear debris but not able to see
No oder
No ode
Other:
No Stranded Fish or mussels - 20 minute search
Communication with Others at Project Site:
Photo Log: Shot down to discharge <u>Y</u> Looking Upstream to Dam <u>X</u>
Looking East Raisin River Looking Upstream to Kedron
Other: Swain's Park, Wolf Lake Road / Sign
Sec El Korion
Recorder: Leabury (30
present
15' 21 duts
1,5
L'int
the buseup

Date: 9, 29, 23 Drawdown Date 45
Arrive Time: O650 Depart Time: O9.45
Staff: Freiburger
Staff Gage Reading 2.58 Time
Optic Viewer 7 0.53 Time 0834
Weather:
Air Temperature 540 F / Sunny
Water Temperature59° F
Water Clarity (i.e. clear, opaque, turbid, muddy) Clear on Tive Faisin
Detail Actions Taken (i.e. details on gate adjustment):  high turbidity block on Kedrom discharge Slight turbidits
No action on gate or sever Swain's turbed 3"
No stranded Fish (30 minutes)
Other:
tree con Slope to Water Williams
Communication with Others at Project Site:
_
Photo Log: Shot down to discharge Looking Upstream to Dam
Looking East Raisin River Looking Upstream to Kedron
Other: Swain's meander in recorsoit
Recorder: Free bu

Date: 9.25.22 Drawdown Date46
Arrive Time: Depart Time:
Staff: Freiburger
Staff Gage Reading 2.56 Time 1532
Optic Viewer
Weather:
Air Temperature 670F/ Clouds
Water Temperature
Water Clarity (i.e. clear, opaque, turbid, muddy)  Clear impound ment river raising  Kelron less toobid still black  Discharge gray however slight turbid.  Lifted right trash rack  Swain's 311 view - sodiment  deposited behind rocks (boulded)  the along channel Margin
Other:
No strankel Fish or musself - 20 minutes
Communication with Others at Project Site:  Spoke with Molady neighbor across  Bridge Street
Photo Log: Shot down to discharge $\underline{V}$ Looking Upstream to Dam $\underline{V}$ .  Looking East Raisin River $\underline{V}$ Looking Upstream to Kedron $\underline{V}$ Other: $\underline{S}\omega_{a_1a_2}$ $\underline{P}_{a_1N}$
Recorder: July

Date: 9.20.23 Drawdown Date 47
Arrive Time: Depart Time:
Staff: Freiburger
Staff Gage Reading 2.54 Time 1022
Optic Viewer
Weather:
Air Temperature $\frac{(5^{\circ} F) / cloud}{}$
Water Temperature
Water Clarity (i.e. clear, opaque, turbid, muddy) Clear river raisin  Kedin black organic Fine 2" visibilit.
Detail Actions Taken (i.e. details on gate adjustment):    Clear Five Paisin
* Chained trash racks on South
* Chained trash racks on South Side up + locked. 2 trash racks
Other:
No Stranded Fish or mussels - 20 minutes
Communication with Others at Project Site:
Dhata Lan. Shat dawn to discharge Ac Looking Unstroom to Dom
Photo Log: Shot down to discharge Looking Upstream to Dam
Other: Swara's Park
Recorder: Luba

Date: 9,27,23 Drawdown Date 48
Arrive Time: 1230 Depart Time: 1230
Staff: Freiburger / Losee
Staff Gage Reading 2.54 (in mud) Time
Optic Viewer 1.08 (on Mud) Time 1/30
Weather:
Air Temperature 630F / clouds
Water Temperature <u>63°</u> F
Water Clarity (i.e. clear, opaque, turbid, muddy)
Detail Actions Taken (i.e. details on gate adjustment):  black Kedoon  clear discher w/ slight to bid!
No action take
No strander Fish or mussell - 20 minutes
Other:
Communication with Others at Project Site: Mike Geenen, Greg Demnins , Rile,
Photo Log: Shot down to discharge Looking Upstream to Dam
Looking East Raisin RiverY Looking Upstream to KedronY
Other:
1

Date: 10.2.23 Drawdown Date 53
Arrive Time: 1230 Depart Time: 1330
Staff: Freiburger
Staff Gage Reading2.40 Time
Optic Viewer Time 1320
Weather:
Air Temperature SICE /Sunny
Water Clarity (i.e. clear, opaque, turbid, muddy) Clear - Kiding - 5 light by to.bid
Water Temperature 72°F  Water Clarity (i.e. clear, opaque, turbid, muddy) Clear - Rour Raising
No action
Other:
No stranded Fish or mussels - 20 minutes
Communication with Others at Project Site:
Photo Log: Shot down to discharge Looking Upstream to Dam   Looking East Raisin River Looking Upstream to Kedron   Other: Swan's Park
Recorder: July

Date: 10.9.23 Drawdown Date	
Arrive Time: Depart Time:	
Staff: Freibulger	
Staff Gage Reading $2.52$ Time $1/30$	
Optic Viewer Viewer Not Time	
Weather:	
Air Temperature 57°F / cloudy	
Water Temperature	
Water Clarity (i.e. clear, opaque, turbid, muddy) Clear discharge + viver v	aisin & Kedner
Detail Actions Taken (i.e. details on gate adjustment): Slight torbidly at 50 can see gravel or by Hom on patches	v cins
pulled out debris in Front of	
Sluce gate	
No Stranded Fish or mussels - 20 minute	
Communication with Others at Project Site:	
Photo Log: Shot down to discharge \(\frac{\capyta}{\chi}\) Looking Upstream to Dam \(\frac{\chi}{\chi}\)	
Looking East Raisin River $X$ Looking Upstream to Kedron $Y$ Other: $Swows$ $Park$	
Otner: - Wolk's Park	
Recorder: Landers	

Date:	3.23	Drawdown	Date	64		ì
Arrive Time:	1258	Depart Tim	e:	•		,
Staff: F	erburger					
Staff Gage Read	ling <u>2.42</u>	Tim	ne/	300 -	mud	around gase wat
Optic Viewer 📐	lieux not	Tim	ne		level	Slightly lower
Weather:	Working					
Air Tem	nperature	F/clow	y			
Water <sup>-</sup>	Temperature	7				
Water (	Clarity (i.e. clear, opaque	e, turbid, mu	ıddy) _	Kedion.	river	raisin clear
	aken (i.e. details on gate			drs che	ms cles	
0 11 .					pav	K Cleor
	out debris in	Front	01			
Sluce	gate					0 4
Walke F	From dam to	dow	inst r	eam o	FS	Wain's Park
Other:						
No	Stranded Fi	٠١ .				
	Stranded TI	54 01	MC	sself	- 180	minutes
5) 10		12.07				
Communication	n with Others at Project	Site:				
						and the second
Photo Log: She	ot down to discharge	<b>y</b> L	ooking	Upstream	to Dam	
Loc	oking East Raisin River	_ <b>X</b> L	ooking-	Upstream	to Kedron	
Ot	her:					
	,					
Recorder:	rely					





# Appendix B

DAILY SUMMARY OF STRANDED AQUATIC ORGANISMS

Surveyor Names: See Individual daily data

Project Name: Upper River Raisin Stream Restoration and Connectivity Project

Water Body: River Raisin

Dam/Reservoir Name: Brooklyn Impoundment

Stream Group: 1

Date	Number	Species	Live (L) and Dead (D)	Length (mm)	Relocated (Y/N)	Time
8.11.33	0	Drawdou	on Indiated			30
8.12.23	D					30
8.13.23	0					30
8.14.23	0					30
8.15.23	0					30
8.16.23	0	7				30
8.17.23	0					30
8.18.23	0					30
8.19.23	D					30
8.20.23	0					50
8.21.23	0					30
8.22.23	0					20
8.23.23	0					30
8.24.23	0					30
8.25.23	D		,			180
8.24.23	0					90
8.27.23	0					90
8.28.23	0					80
8.29.23	0					60
8.31.23	0			·		60
9.1.23	12	Redear	L	101-127	Υ	60
9,1,23	13	Pumpkinseed	L	97 - 129	Υ	
9.1.23	7	Pumpkinscol Bluegill	L	90 - 132	Y	
9.2.23	1	Bluegill	L	153	4	30
9.3.23	0					60
9.4.23	8	Pumpkinseed	L	95 - 127	Y	30
	1	Bluegill	L	107	Ý	
9.5.23	0	J				30

Surveyor Names: See Individual daily idata alt sheetse

Project Name: Upper River Raisin Stream Restoration and Connectivity Project

Water Body: River Raisin

Dam/Reservoir Name: Brooklyn Impoundment

Stream Group: 1

Date	Number	Species	Live (L) and Dead (D)	Length (mm)	Relocated (Y/N)
9.6.23	16	Pumpkinsped	L	76-130	Y
9.6.23	23	Green Sun Fish	L	76-149	Ý
9.6.23	7	Hubrid Sun Fish	L	104-156	Ý
9.6.23	7	Pumpkinseed Green Sun Fish Hybrid Sun Fish Bluegill	L	73-127	Υ
-					
					-
	7				
	<u> </u>				

Surveyor Names: See Individual daily data Sheets

Project Name: Upper River Raisin Stream Restoration and Connectivity Project

Water Body: River Raisin

Dam/Reservoir Name: Brooklyn Impoundment

Stream Group: 1

Date	Number	Species	Live (L) and Dead (D)	Length (mm)	Relocated (Y/N)	time
9.11.23	a	Brown bullhead	L	254,308	Y	120
11	1	Black Crappie	L	58	4	
1 (	l	Clark Crappie	L	66	Y	
Π.	1	Clack Crappie	L	217	Y	
11	15	Bluegill	L	50-60	Y	
lı	7	Bluggill	L	75-104	Y	
1(	7	Pumpkinseed	L	100-130	Y	
l (	3	Green syntish	<u>L</u>	100-135	Y	
l1		Coiant Floater	P	84my lengh	$\sim$	
	1	Green syntish Giant Floater -5 species-		54mm widh	-37=	_
9.10.23	Ц	Black Ciappie	L	53 - 76	Y	60
11	30	Bluegill	L	52-65	Ý	
l ·	15	Bluegill	L	104-132	Ý	
(1	29	PumpKinsal	L	78-108	Y	
11	12	Hybrid Sunfish	L	102 - 132	Y	
)·	1	Golden shiner	L	162	Ý	
١,	2	Common Shiner	_	70-80	7	
1c	\	Common Carp	L	163	Y	
		- 7 species -				
9.9.23	0					60
9.8.23	0				<del>                                     </del>	60
9.7.23	0					60
					(	
					-	

Surveyor Names: See Individual Daily Data Sheets

Project Name: Upper River Raisin Stream Restoration and Connectivity Project

Water Body: River Raisin

Dam/Reservoir Name: Brooklyn Impoundment

Stream Group: 1

Date	Number	Species		Live (L) and Dead (D)	Length (mm)	Relocated (Y/N)
9.12.23	0					
1.13.23	0					
9.14.23	D					
9.15.23	0					
9.11.23	0					
9.17.23	0		* opene	l gale co	mpletely impo	ond ment
9.18-23	0		9 de	Datered	, , , ,	
9.19.23	0					
9.20.29	2					
9.21.23	O		00000	1 west tro	1sh rack on	09/18/23
9. 22. 23	-		,	H. Carlot		' '
9.23.23	No.					
9-24.23	0					
9.25.23	0					
9.26.23	0		* Goenel	trash rack	to the we	, <del> </del>
9.27.23	0		, ,			
9.28-25						
9.29.23	-					
1.30.23	-					
10.1.23	-					
16.2.23	0					
10.9.23	0					
0.13,23	0					
10.13.23	)	Carp		D	7 250 MM	N
10.13.23		Carp		D	7 250 MM	N
10.13.23	}	Carp		D	7 250 MM	N
10.13.23	/	Northern	Rike	D	7250 MM	N
	y all	these Fi	sh have	been	acon For	
		Some.	time pro	bably sever	ral weeks	





# Appendix C

PHOTOS OF STRANDED AQUATIC ORGANISMS



#### URRWRCP Stranded Aquatic Organism Survey Site Photographs



Photo 1
Niswander Staff collecting fish at upstream Brooklyn Dam abutment.



Photo 2
Pumpkinseed (*Lepomis gibbosus*).





Photo 3
Green sunfish (Lepomis cyanellus).



Photo 4
Bluegill (*Lepomis macrochirus*).





Photo 5
Hybrid sunfish (*Lepomis* spp.).



Photo 6
Black crappie (Pomoxis nigromaculatus).





**Photo 7** Golden shiner (*Notemigonus crysoleucas*).



**Photo 8** Brown bullhead (*Ameriurus nebulosus*).





Photo 9
Common carp (Cyprinus carpio).



Photo 10
Giant floater (Pyganodon grandis).



Photo 11
Giant floater (Pyganodon grandis).